THE STATE UNIVERSITY OF NEW JERSEY

RUTGERS

Weather Information for Decision Makers

Northeast Monthly Climate Update

Dr. David Robinson NJ State Climatologist Office of the New Jersey State Climatologist Rutgers University



Seaside Heights, NJ 30 October 2012

February 25, 2016

Office of the NJ State Climatologist

Data

Information

Knowledge

Decision

RUTGERS

at Rutgers University

e Kilmer Avenue 🔹 Lucy Stone Hall B224 🕓 Piscataway, NJ 08854 Office of the New Jersey State Climatologist · Rutgers University

Home

Latest from the NJWxNet

Latest temperatures across NJ appear in the above map. Click on the

map or here, the New Jersey Weather and Climate Network,

Quick Links NJWxNet New Jersey Forecast

National Forecast NOAA Climate Watch

NJ

Current Conditions Current Forecasts Climate Information

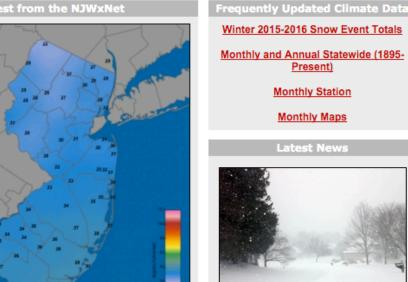
US

Current Conditions Current Forecasts Climate Information

Other Coastal Observations El Niño/La Niña Hurricanes

ONJSC

Outreach About ONJSC Research Staff



Snow in Hillsborough (Somerset County) on the morning of January 23rd.

RUTGERS

New Jersey Agricultural Experiment Station

A Winter Sampler: January 2016 Recap

Dr. David A. Robinson New Jersey State Climatologist Echnusov 9, 2016

NJclimate.org

for much more information.

Appreciating Variations & Extremes







Jerry McCrea, The Star-Ledger



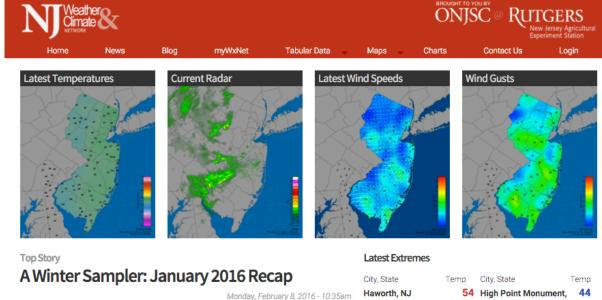








New Jersey Weather & Climate **Network**



http:// njweather.org



While average monthly temperature and precipitation (rain and melted snow) did not vary much from their long term averages, January 2016 certainly had enough of a

City, State	Temp	City, State	Temp
Haworth, NJ	54	High Point Monument,	44
Hawthorne, NJ	53	NJ	
Oceanport, NJ	53	Greenwich, NJ	44
Jersey City, NJ	53	Kingwood, NJ	45
Sea Girt, NJ	53	High Point, NJ	45
		Pittstown, NJ	46

most current information as of Feb 25 8:59 AM

Latest Conditions & Forecast New Brunswick, NJ Rutgers University Meteorology Program



Wind 20 mph from the WSW

Wind Gust

24 mph from the WSW

RUTGERS

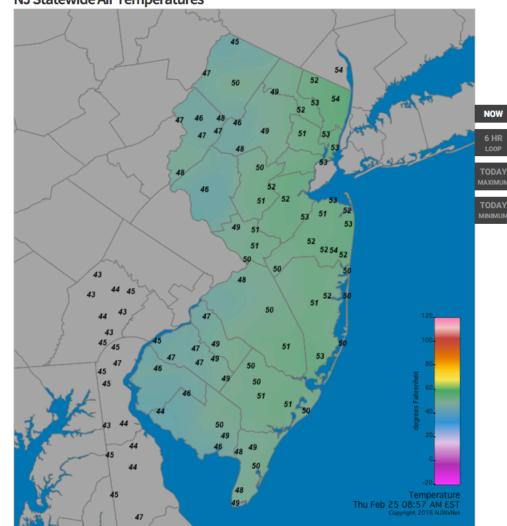


Maps

NJ Statewide Air Temperatures

Statewide Maps Air Temperature Wind Chill **Barometric Pressure** Dewpoint Precipitation **Relative Humidity** Soil Water Content Soil Temperature Solar Radiation Wind Gusts Wind Speed Radar Radar/Precip Composite Radar: 1 Hour Precip Radar: Storm Total Precip Satellite - Visible Satellite - Infrared Color Satellite - Water Vapor Station Locations

Northern New Jersey Central New Jersey Southern New Jersey NY Metro Area Philadelphia Metro Area Mid Atlantic



RUTGERS

Home	News Blog	myWxNet	Tabular Data	-	Maps	Ch	narts	Con	ntact Us	Experiment L	Login
Jersey City, N					_						
Liberty Science Ce	enter	SET AS FAVORITE			S	earch b	y zipco	de or cit	y/state	G	0
Latest NWS Foreca		Latest Condition	าร						14	lind	
	Today A slight chance of					Ν		7	' mph fi	<u>find</u> r om the	e S
0000	showers after 9am.			°F					Win	d Gust	
20%	Increasing clouds, with a temperature rising to near			÷	W	1	E	13	3 mph f	rom th	e S
Slight Chance Showers and Breezy	57 by 10am, then falling to around 48 during the										
57 °F	remainder of the day.					Sum					
	Tonight			_							
	Mostly cloudy, with a low	Temperature	Now 53	This 51	Hour 54	Last 48	6 hr 55	48	day 58	Last 41	24 hr
	around 30. Wind chill	WindChill	47								
man	values between 20 and 25. West wind 16 to 18	Dewpoint	43	43	46	43	54	43	57	40	59
Mostly Cloudy	mph, with gusts as high as 29 mph.	Wind Speed/Gust	7		15		15		24		34
30 °F		Precip		0.0	00	0.0	00	0.	02		.11
30 F											
30 F				ues in blue expande							
30 F	Friday		View	ues in blue expande							
30 F	Mostly sunny, with a high near 39. Wind chill values	Trends and Clim	View	expande	d tabula	r data fo	or this s	station: <u>5</u>			
30 F	Mostly sunny, with a high	Trends and Clim	View	expande Tem	d tabula peratur	r data fo	or this s w Point	station: <u>5</u>			<u>ly / C</u>
JU P Mostly Sunny	Mostly sunny, with a high near 39. Wind chill values between 20 and 30. Northwest wind 16 to 18 mph, with gusts as high	Trends and Clim	View	expande	d tabula peratur	r data fo	or this s w Point	station: <u>5</u>			<u>ly / D</u>
	Mostly sunny, with a high near 39. Wind chill values between 20 and 30. Northwest wind 16 to 18	65	View	expande Tem	d tabula peratur	r data fo	or this s w Point	station: <u>5</u>			<u>ly / D</u>
Mostly Sunny	Mostly sunny, with a high near 39. Wind chill values between 20 and 30. Northwest wind 16 to 18 mph, with gusts as high as 28 mph.		View	expande Tem	d tabula peratur	r data fo	or this s w Point	station: <u>5</u>			<u>ly / D</u>
Mostly Sunny	Mostly sunny, with a high near 39. Wind chill values between 20 and 30. Northwest wind 16 to 18 mph, with gusts as high as 28 mph. Friday Night	65	View	expande Tem	d tabula peratur	r data fo	or this s w Point	station: <u>5</u>			<u>ly / D</u>
Mostly Sunny	Mostly sunny, with a high near 39. Wind chill values between 20 and 30. Northwest wind 16 to 18 mph, with gusts as high as 28 mph.	65	View	expande Tem	d tabula peratur	r data fo	or this s w Point	station: <u>5</u>			<u>ly / D</u>
Mostly Sunny	Mostly sunny, with a high near 39. Wind chill values between 20 and 30. Northwest wind 16 to 18 mph, with gusts as high as 28 mph. Friday Night Mostly clear, with a low around 21. Wind chill values between 15 and	65	View	expande Tem	d tabula peratur	r data fo	or this s w Point	station: <u>5</u>			
Mostly Sunny	Mostly sunny, with a high near 39. Wind chill values between 20 and 30. Northwest wind 16 to 18 mph, with gusts as high as 28 mph. Friday Night Mostly clear, with a low around 21. Wind chill	emperature (°F) 20 29 29	View	expande Tem	d tabula peratur	r data fo	or this s w Point	station: <u>5</u>			<u>ly / D</u>
Mostly Sunny 39 °F	Mostly sunny, with a high near 39. Wind chill values between 20 and 30. Northwest wind 16 to 18 mph, with gusts as high as 28 mph. Friday Night Mostly clear, with a low around 21. Wind chill values between 15 and 20. Northwest wind 7 to	(f) file 60	View	expande Tem	d tabula peratur	r data fo	or this s w Point	station: <u>5</u>			<u>ly / D</u>
Mostly Sunny 39 °F Mostly Clear	Mostly sunny, with a high near 39. Wind chill values between 20 and 30. Northwest wind 16 to 18 mph, with gusts as high as 28 mph. Friday Night Mostly clear, with a low around 21. Wind chill values between 15 and 20. Northwest wind 7 to	emperature (°F) 20 29 29	View	expande Tem	d tabula peratur	r data fo	or this s w Point	station: <u>5</u>			<u>ly / D</u>
Mostly Sunny 39 °F Mostly Clear	Mostly sunny, with a high near 39. Wind chill values between 20 and 30. Northwest wind 16 to 18 mph, with gusts as high as 28 mph. Friday Night Mostly clear, with a low around 21. Wind chill values between 15 and 20. Northwest wind 7 to	65 60 55 50 45 40 40	View	expande Tem	d tabula peratur	r data fo	or this s w Point	station: <u>5</u>			<u>ly / D</u>
Mostly Sunny 39 °F Mostly Clear	Mostly sunny, with a high near 39. Wind chill values between 20 and 30. Northwest wind 16 to 18 mph, with gusts as high as 28 mph. Friday Night Mostly clear, with a low around 21. Wind chill values between 15 and 20. Northwest wind 7 to 14 mph. Saturday Sunny, with a high near	65 60 00 45 45	View	expande Tem	d tabula	r data fo	or this s w Point	station: <u>5</u>			<u>ly / D</u>
Mostly Sunny 39 °F Mostly Clear	Mostly sunny, with a high near 39. Wind chill values between 20 and 30. Northwest wind 16 to 18 mph, with gusts as high as 28 mph. Friday Night Mostly clear, with a low around 21. Wind chill values between 15 and 20. Northwest wind 7 to 14 mph.	65 60 55 50 45 40 40	View of the second seco	Tem Jersey Cit	d tabula	r data for re / Dev n County, 	25. F	station: <u>6</u> 11)	04:00	Nour	
Mostly Sunny 39 °F Mostly Clear	Mostly sunny, with a high near 39. Wind chill values between 20 and 30. Northwest wind 16 to 18 mph, with gusts as high as 28 mph. Friday Night Mostly clear, with a low around 21. Wind chill values between 15 and 20. Northwest wind 7 to 14 mph. Saturday Sunny, with a high near 39. Southwest wind 6 to 9	65 60 55 50 45 40 40	View of the second seco	Tem Jersey Cit	d tabula	r data for re / Dev n County, 	25. F	station: <u>5</u>	04:00	Nour	

Includes the New Jersey Mesonet

35 Mesonet sites measure: Air temperature Wind speed and direction Dew point/Relative Humidity Precipitation Air pressure Solar radiation Soil temperature Soil Moisture

Cellular communications

GERS

Ability for expansion built into station design






Sea Girt

The New Jersey SafetyNet

24 SafetyNet sites measure: Air temperature Wind speed and direction Dew point/Relative Humidity Precipitation Air pressure



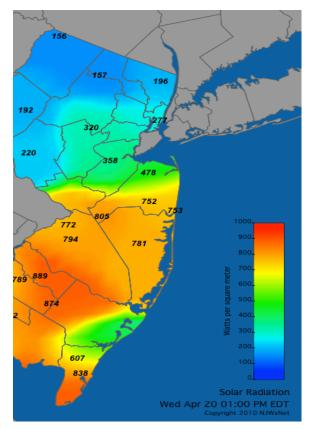
Cellular communications



GERS

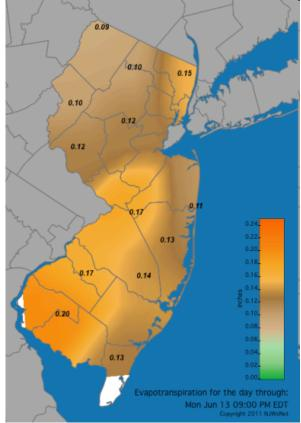
Hope State Police Barracks November 12, 2003

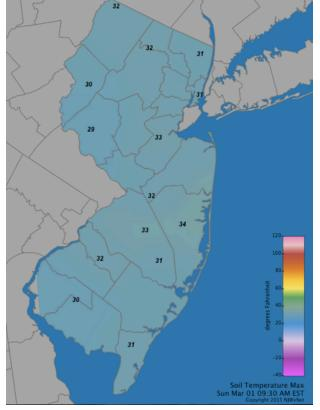




Solar Radiation

Unique variables for the agricultural community





Soil temperature and moisture

Evapotranspiration

RUTGERS

N	Weather Climate	&						ON	IJSC @ RUT	GERS / Jersey Agricultural eniment Station
	Home	News	Blog	myWxNet	Tabular Data	Maps	.	Charts	Contact Us	Login

Data Viewer

< BACK 5 MINUTES FORWARD 5 MINUTES >

Search:

Copy Print Save

NEW SEARCH

City	State	Eastern Time	Source	Temp	DewPt	RH	BP	5 Min Precip	Wind Speed	Wind Dir	5 Min Wind Max	5 Min Wind Max Dir
Atlantic City Marina	NJ	2015-05-05 21:35	SafetyNet	61			30.22	0.00	10	SW	11	SW
Basking Ridge	NJ	2015-05-05 21:35	Mesonet	66	59	78	30.17	0.00	0	S	0	s
Berkeley Twp.	NJ	2015-05-05 21:35	Mesonet	66	62	86	30.18	0.00	2	SSW	2	SSW
Bivalve	NJ	2015-05-05 21:35	SafetyNet	65				0.00	0	SSW	0	N
Cape May Court House	NJ	2015-05-05 21:35	Mesonet	66	57	73		0.00	1	WSW	3	SW
Charlotteburg	NJ	2015-05-05 21:35	Mesonet	66	51	60	30.22	0.00	1	WSW	1	WSW
Chatham Twp.	NJ	2015-05-05 21:35	SafetyNet					0.00	0	WNW	0	N
Cherry Hill	NJ	2015-05-05 21:35	Mesonet	74	60	61		0.00	0	SW	2	SW
Clayton	NJ	2015-05-05 21:35	SafetyNet	71			30.20	0.00				
🔻 Dennis Twp.	NJ	2015-05-05 21:35	Mesonet	68	59	72		0.00	5	SSW	8	SW
Egg Harbor Twp.	NJ	2015-05-05 21:35	Mesonet	65	55	71		0.00	0	SW	1	s
Greenwich	NJ	2015-05-05 21:35	Mesonet	67	62	86		0.05	5	SW	16	WSW
Hackettstown	NJ	2015-05-05 21:35	SafetyNet	66			30.22	0.00	0	SSW	0	N
Hamilton	NJ	2015-05-05 21:35	Mesonet	70	60	71		0.00	0	NNW	0	NNW
Hammonton	NJ	2015-05-05 21:35	Mesonet	72	56	57		0.00	3	SW	5	WSW
Harvey Cedars	NJ	2015-05-05 21:35	SafetyNet	65			30.20	0.00	12	ENE	14	ENE
Haworth	NJ	2015-05-05 21:35	Mesonet	67	55	65	30.16	0.00	0	SW	0	s
Hawthorne	NJ	2015-05-05 21:35	SafetyNet	67			30.16	0.00	0	SE	0	N
High Point	NJ	2015-05-05 21:35	Mesonet	69	34	28	30.27	0.00	3	NW	6	NW
High Pt. Monument	NJ	2015-05-05 21:35	SafetyNet	67	42	40		0.00	8	NNW	10	N
Hillsborough	NJ	2015-05-05 21:35	SafetyNet	69			30.08	0.00	0	NNE	0	N

RUTGERS



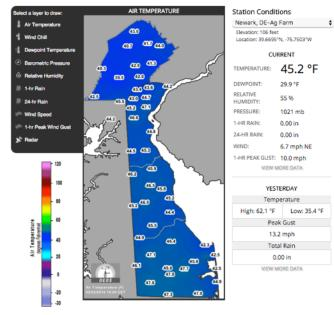
DELAWARE ENVIRONMENTAL OBSERVING SYSTEM About

Data

Applications Climate #

Current Conditions

Updated: February 22 2016 10:26 (US/Eastern)



Project Highlights

Stay Connected...

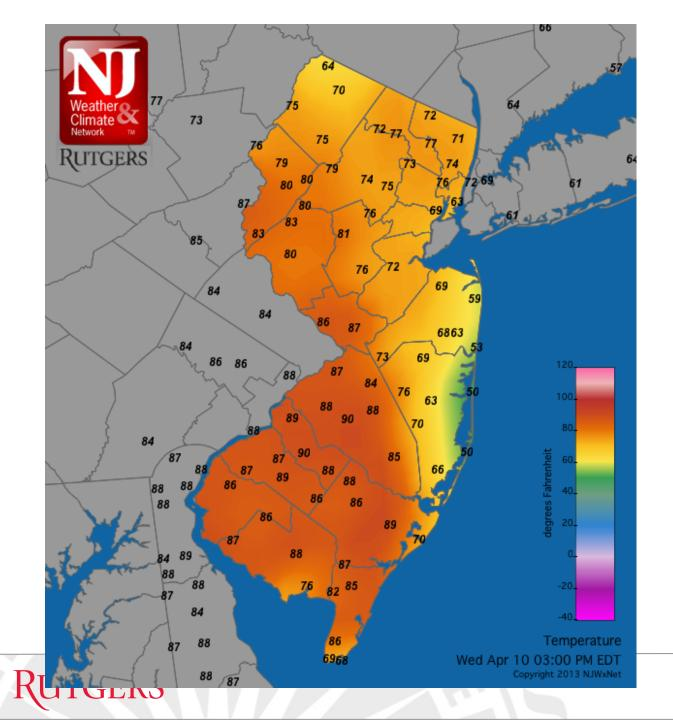
→ Share



Neighboring Mesonets



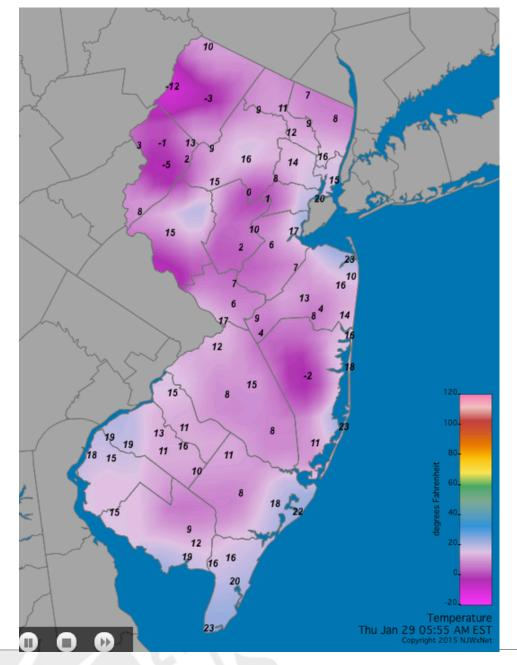
RUTGERS



Sea Breeze and backdoor cold front:

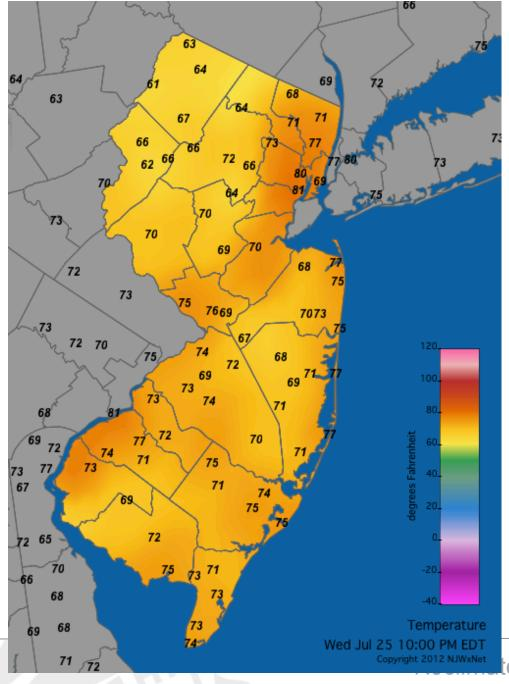
April 10, 2013 3 PM

29 January 2015 5:55 AM




NJclimate.org

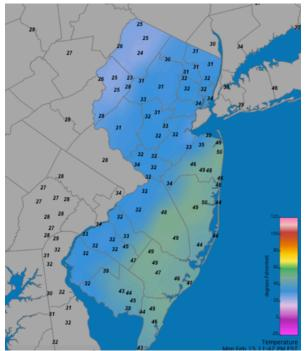
25 July 2012 10:00 PM



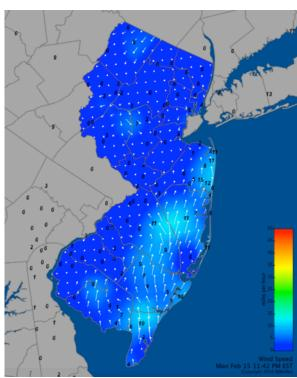
RUTGERS

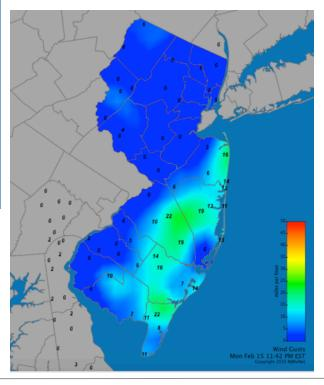
te.org





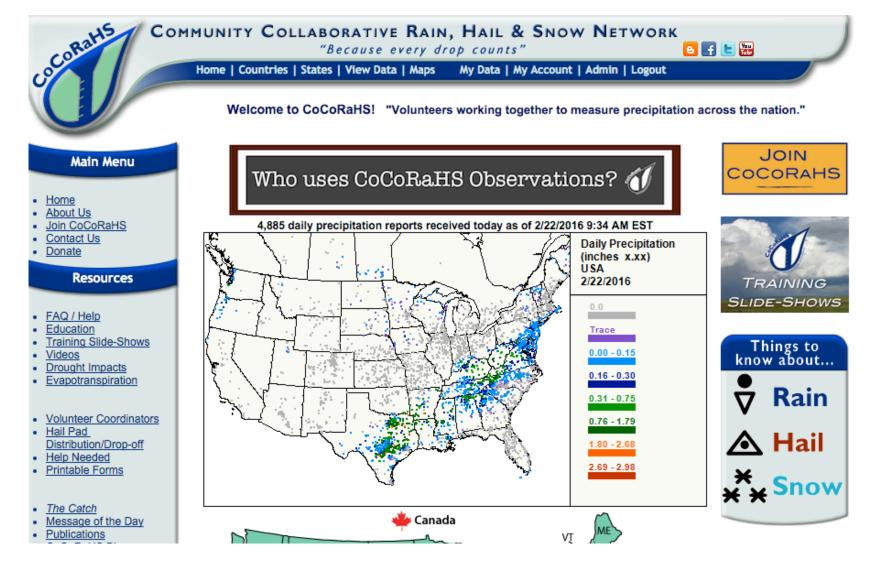
Scouring out cold air: 15 Feb 2016 11:42PM





RUTGERS

CoCoRaHS: Citizen science at its best!



RUTGERS

NJ Community Collaborative Rain, Hail and Snow Network



Daily observations by trained volunteers of all ages

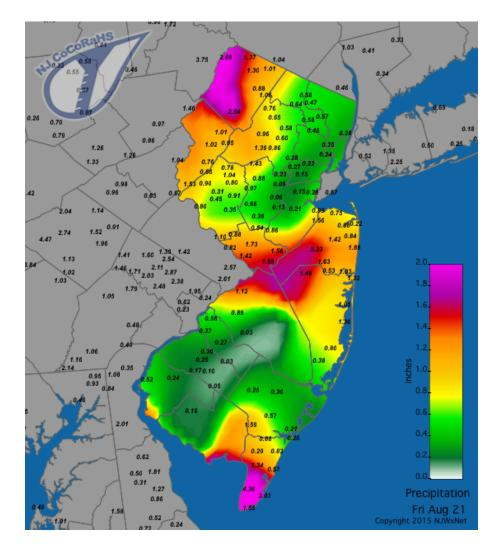
Augmenting automated precipitation observations

RUTGERS

NJclimate.org

19

Community Collaborative Rain, Hail and Snow Network:





www.cocorahs.org

7AM 20 Aug – 7AM 21 Aug 2015

RUTGERS

29 October 2011 snow storm

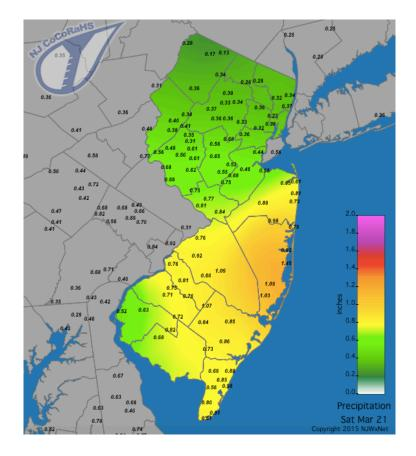






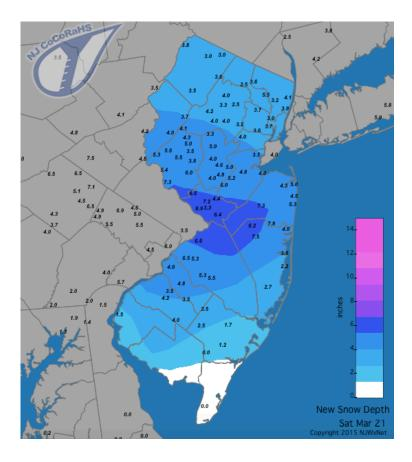


CoCoRaHS event:



RUTGERS

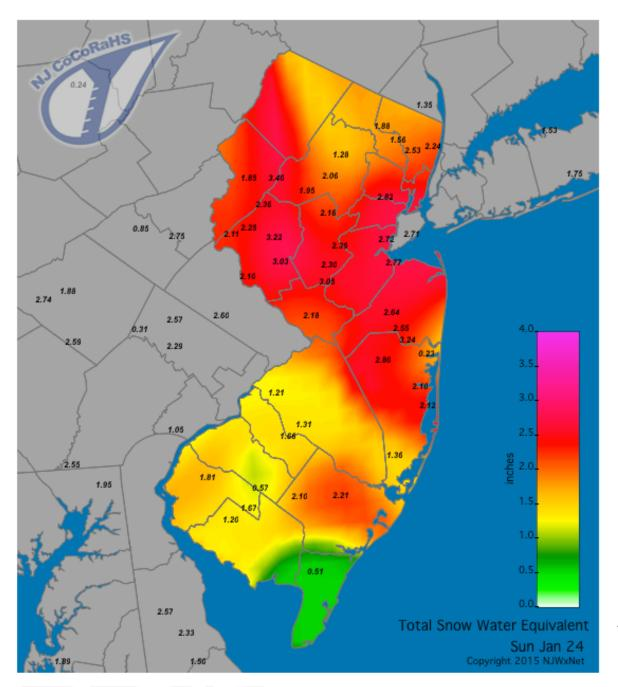
7AM 20 March to 7AM 21 March, 2015



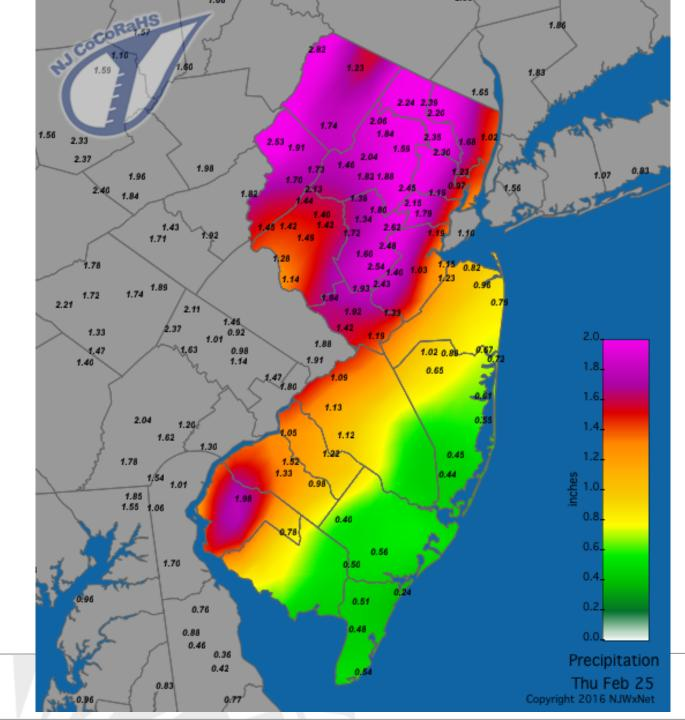
www.cocorahs.org

Snow water equivalent

24 Jan 2016

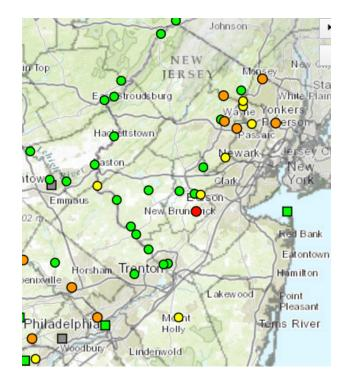


7AM 24 Feb – 7AM 25 Feb 2016 ...aka, the past CoCo day




5 Minute NJWxNet observations at Hillsborough 10:25-11:30 PM 24 February 2016

City	State	Eastern Time	Source	Temp	DewPt	RH	BP	5 Min Precip	Wind Speed	Wind Dir	5 Min Wind Max	5 Min Wind Max Dir
 Hillsborough 	NJ	2016-02-24 23:30	SafetyNet	58			29.31	0.01	11	NW	20	WNW
 Hillsborough 	NJ	2016-02-24 23:25	SafetyNet	59			29.31	0.01	13	NW	24	WNW
 Hillsborough 	NJ	2016-02-24 23:20	SafetyNet	59			29.31	0.28	19	NW	29	N
 Hillsborough 	NJ	2016-02-24 23:15	SafetyNet	59			29.34	0.11	8	w	17	NNW
 Hillsborough 	NJ	2016-02-24 23:10	SafetyNet	59			29.30	0.01	0	N	9	NW
 Hillsborough 	NJ	2016-02-24 23:05	SafetyNet	59			29.31	0.07	5	NW	12	WSW
 Hillsborough 	NJ	2016-02-24 23:00	SafetyNet	60			29.31	0.05	7	w	19	w
 Hillsborough 	NJ	2016-02-24 22:55	SafetyNet	60			29.32	0.12	10	NW	21	WNW
 Hillsborough 	NJ	2016-02-24 22:50	SafetyNet	60			29.35	0.18	7	NW	20	WNW
 Hillsborough 	NJ	2016-02-24 22:45	SafetyNet	61			29.34	0.12	12	w	29	NW
 Hillsborough 	NJ	2016-02-24 22:40	SafetyNet	63			29.34	0.15	23	NW	18	NW
 Hillsborough 	NJ	2016-02-24 22:35	SafetyNet	63			29.32	0.06	3	NW	21	WNW
 Hillsborough 	NJ	2016-02-24 22:30	SafetyNet	63			29.32	0.01	7	WSW	25	w
 Hillsborough 	NJ	2016-02-24 22:25	SafetyNet	63			29.32	0.01	16	WSW	28	WSW





A great deal of water in a short period of time certainly has its impacts on streams and rivers: Millstone R. Basin, NJ morning of 25 February 2016



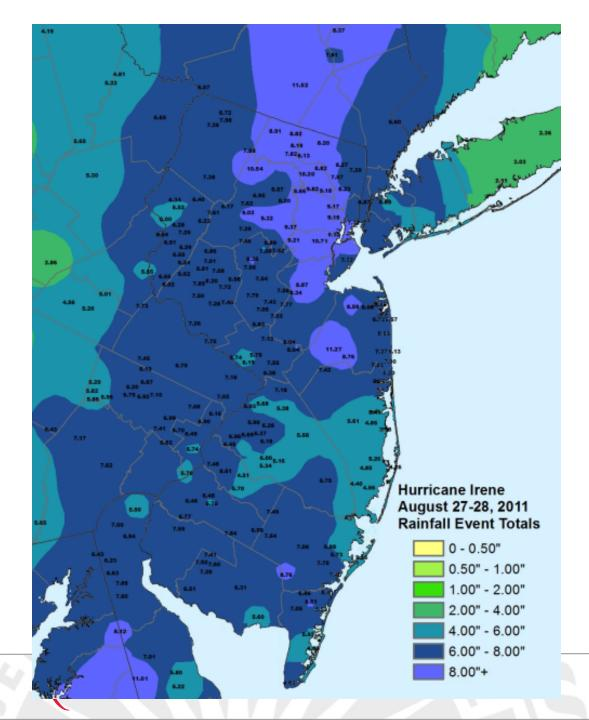




Irene August 2011



RUTGERS



Irene rainfall: station observations

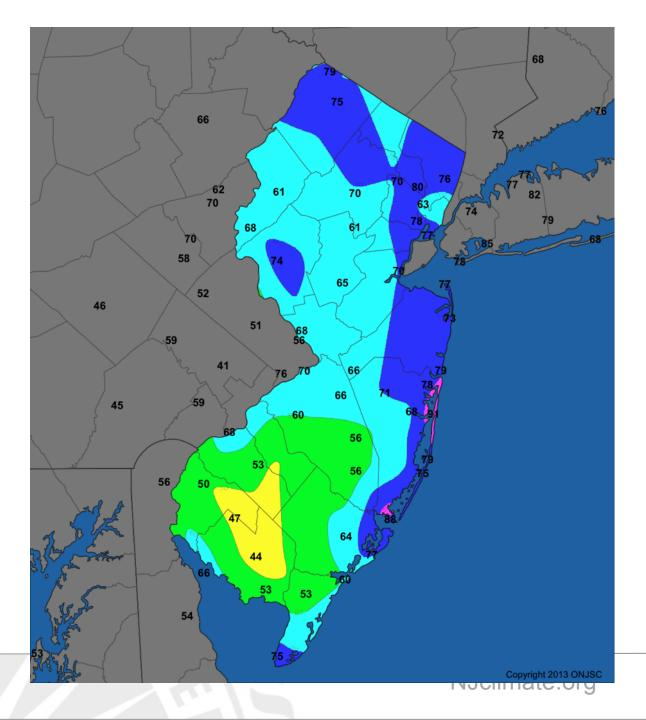
Sandy October 2012



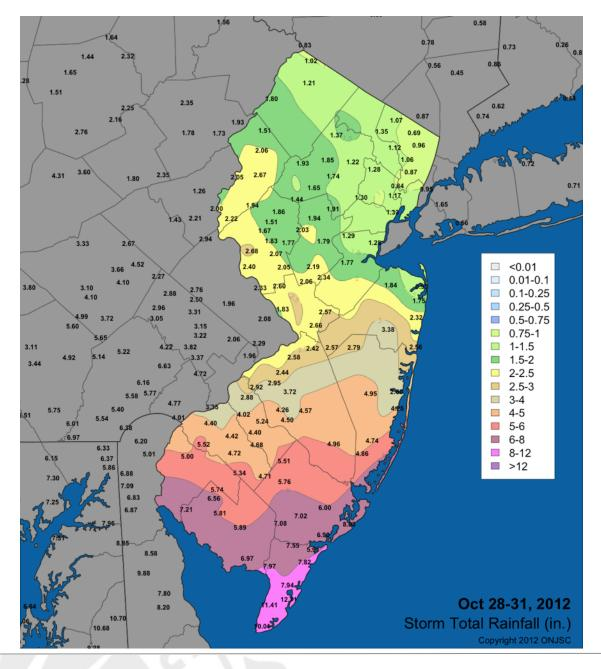





Sandy Maximum Wind Gusts Oct 29-30, 2012



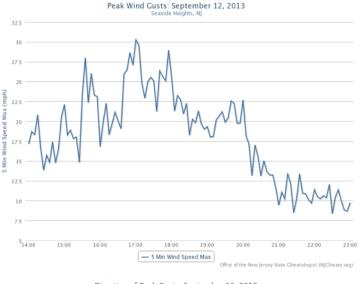
Sandy Total Precipitation Oct 29-31, 2012



RUTGERS



Seaside Park/Heights 12 September 2013



Direction of Peak Gusts: September 12, 2013 Seaside Heights, NJ



US Forest Service NJ Fire Danger Monitoring Console

Site	Air Temp	RH	Wind Sp	Peak Gust	Wind Dir	10hr Fuel Moisture	10hr Fuel Temp	24hr Precip
Ancora Hospital	53	34	2	8	wsw	13	59	
Berkeley Twp.	45	51	8	12	SE	12	51	0.03
Cedar Bridge	47	47	5	11	SSE	16	52	0.04
Coyle Field	53	39	2	8	ESE	9	61	
Cream Ridge	51	45	2	6	SSE	13	54	0.06
Forsythe	47	60	9	14	E			
Fort Dix I	54	38	1	9	ESE	16		0.01
Hammonton	50	45	4	10	SE			0.00
Howell	47	50	5	10	SE			0.00
Jackson	53	36	4	8	sw	9	60	
Lakehurst		39	7		WNW			
Oswego Lake	46	52	1	10	SE	15	49	0.00
Piney Hollow	53	37	0	3	sw			0.00
Silas Little	50	35	4	4	NNW	11	56	0.00
Upper Deerfield	51	52	2	6	ENE			0.00
Woodbine	44	58	3	11	SE			0.05

Most recent information collected as of February 22, 2016, 4:25 pm

Legend:			
Relative Humidity	< 40%	< 30%	< 20%
Wind Speed/Gust	> 15	> 20	> 25
Fuel Moisture	< 20	< 15	< 10

This page will automatically reload every 60 seconds.

RUTGERS

US Forest Service NJ Fire Danger Monitoring Console

Site	Air Temp	RH	Wind Sp	Peak Gust	Wind Dir	10hr Fuel Moisture	10hr Fuel Temp	24hr Precip
Ancora Hospital	52	60	10	25	sw	24	56	
Berkeley Twp.	52	72	12	26	sw	33	52	0.76
Cedar Bridge	49	76	7	16	sw	52	48	0.81
Coyle Field	52	68	7	18	sw	25	50	
Cream Ridge	51	73	13	32	w	33	50	0.76
Forsythe	51	74	6	17	SSW			
Fort Dix I	51	70	6	13	wsw	53		0.74
Hammonton	51	61	11	28	wsw			0.61
Howell	53	68	4	13	ssw			0.90
Jackson	52	74	8	16	SSW	27	50	
Oswego Lake	52	64	13	26	sw	39	53	0.73
Piney Hollow	51	61	4	17	wsw			0.57
Silas Little	51	64	15	17	sw	67	48	0.68
Upper Deerfield	48	66	15	25	w			0.81
Woodbine	50	65	17	26	wsw			0.54

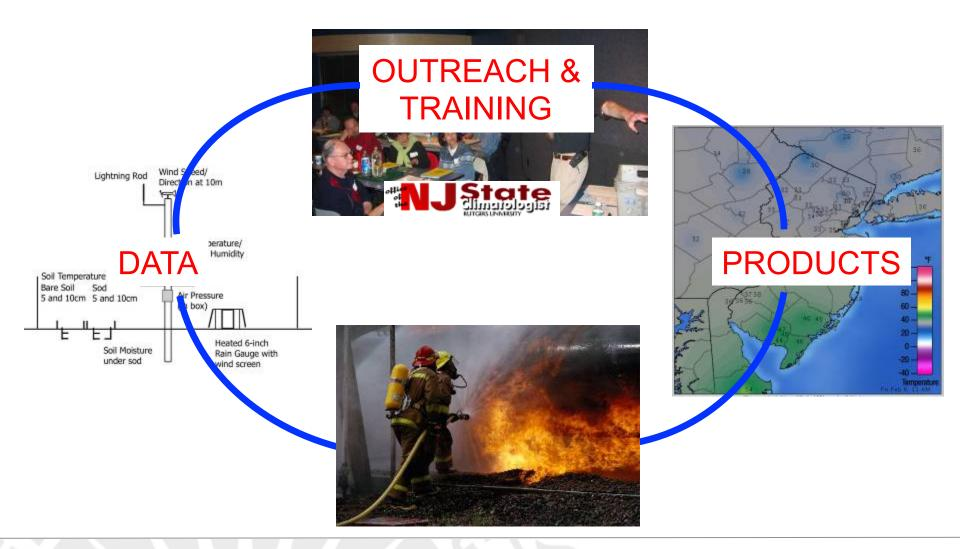
.. . .

Legend:								
Relative Humidity	< 40%		< 30%		< 20%			
Wind Speed/Gust	> 15		> 20		> 25			
Fuel Moisture	< 20		< 15		< 10			

This page will automatically reload every 60 seconds.

GERS

Helping make critical decisions



RUTGERS

Thanks

david.robinson@rutgers.edu NJclimate.org